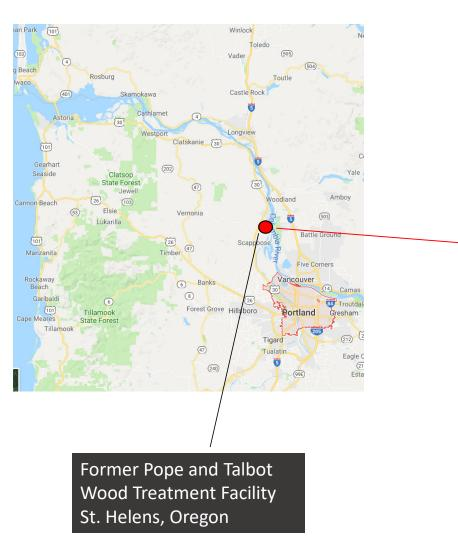
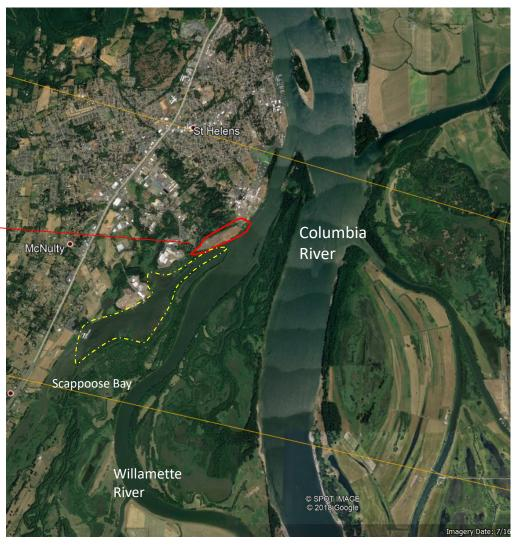

Sampling Sediment and Porewater in the Lower Willamette River St. Helens, Oregon

Henning Larsen, R.G. Oregon Dept of Environmental Quality







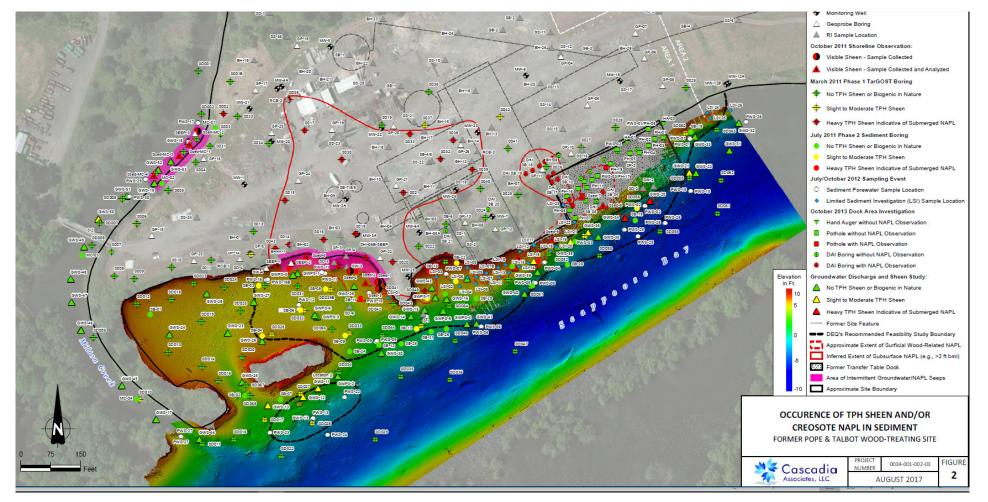
Pope and Talbot Facility Circa 1929 - Operations Ceased in 1960

Former facility and operational areas covered by 2 -21 ft of river dredge spoils

How it Looks Today



Former Pope and Talbot Facility - In-Water Remedial Investigation



Sampling Sediment Porewater in the Lower Wilamette River, EPA GW-SW Interaction Workshop, November 16, 2018; Henning Larsen R.G., Oregon DEQ



Creosote saturated wood waste



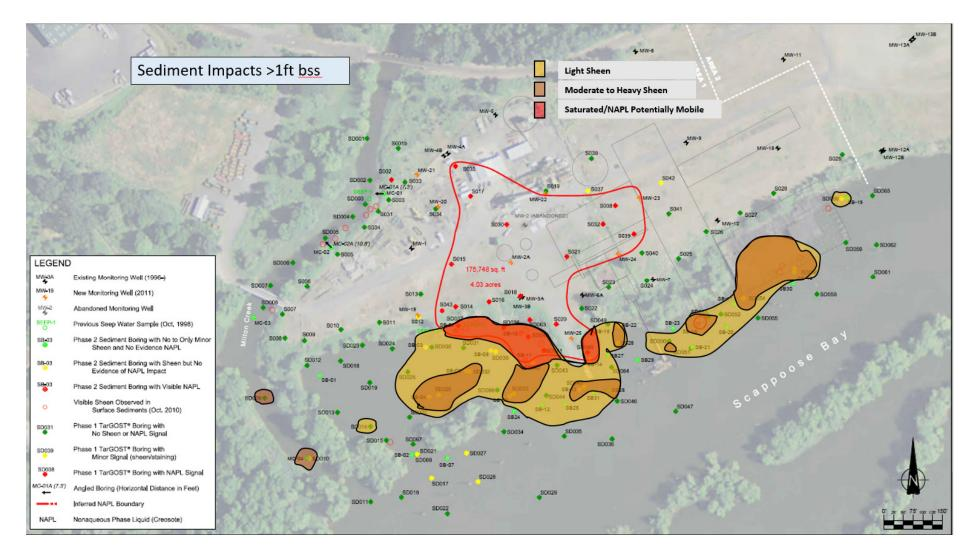
NAPL Blebs

Conditions Beneath the Surface



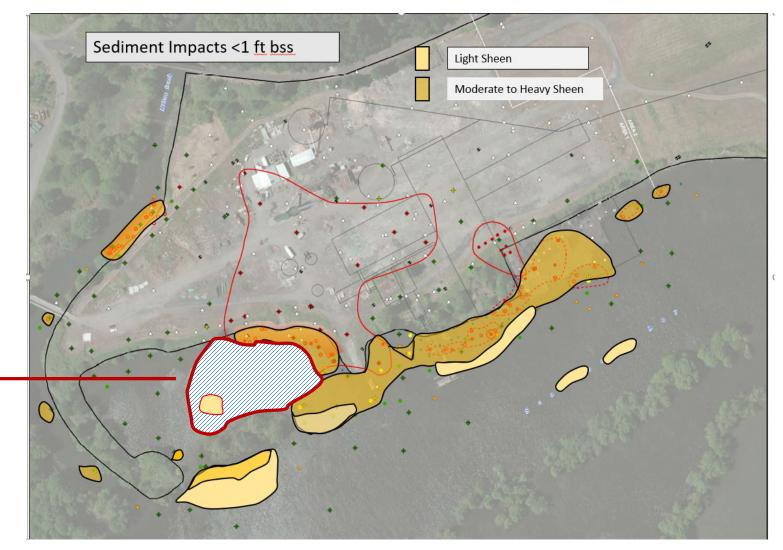
Surface Water Sheens

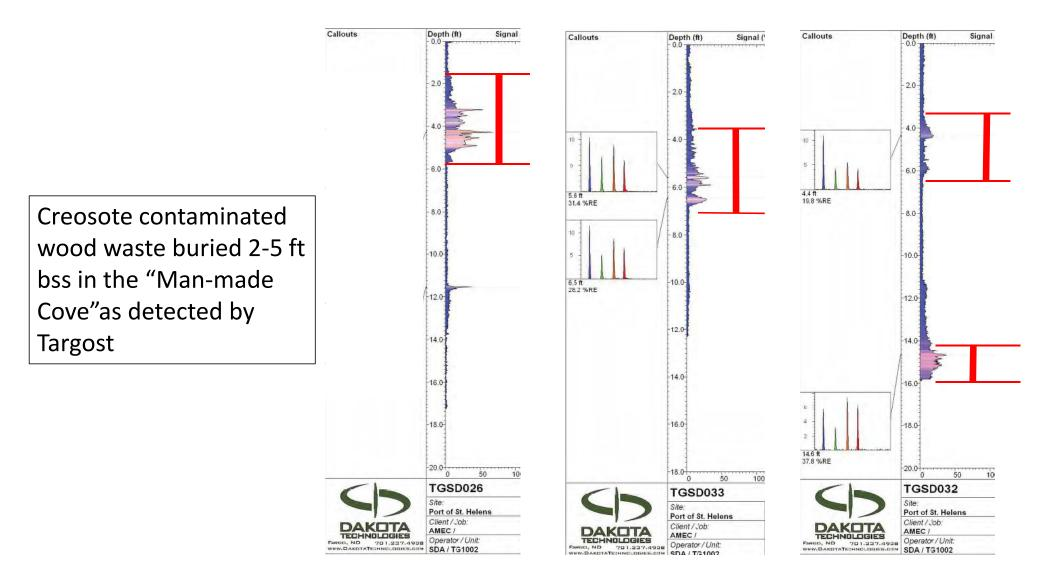




Focus of Pore Water Evaluation

Approximately 2 acres of Sediment area with 2-3 ft thick creosote contaminated wood waste covered by 2-6 ft of fine texture sediments deposited over the last 60 years





Approach – Focused Assessment of Exposure Point Concentrations in the Benthic Environment

Develop a Conceptual Site Model for Benthic Habitat

- Define the depth of the biologically active zone
- Identify sampling periods representing relatively worst-case seasonal conditions
- Develop a vertical profile of contaminant levels in Sediment and Pore-water
- Apply a robust analytical program reflecting the complexity of petroleum chemistry

Determining the Depth of the Biologically Active Zone

Literature Review



Table 5. Biologically Relevant Sediment Depths—Biotic Zones—for Decisions Related to Ecological Assessment or Remediation. The biotic zone noted in column 2 is

Habitat Type	Biotic Zone (cm)	Biotic zone (cm) (Considering Biomass)
Lotic		
Stream Coarse Grained/Sand	35	
Stream Coarse Grained/Sand with Fines ^b	25	
River Coarse Grained/Sand with Fines ^b	15	

DETERMINATION OF THE BIOLOGICALLY RELEVANT SAMPLING DEPTH FOR TERRESTRIAL AND AQUATIC ECOLOGICAL RISK ASSESSMENTS

EPA/600/R-15/176 ERASC-015F October 2015

Direct Observations using "Powergrab" version of the clam shell-type sampler

- Bioturbation
- Redox Conditions
- Substrate/Sediment Texture and composition

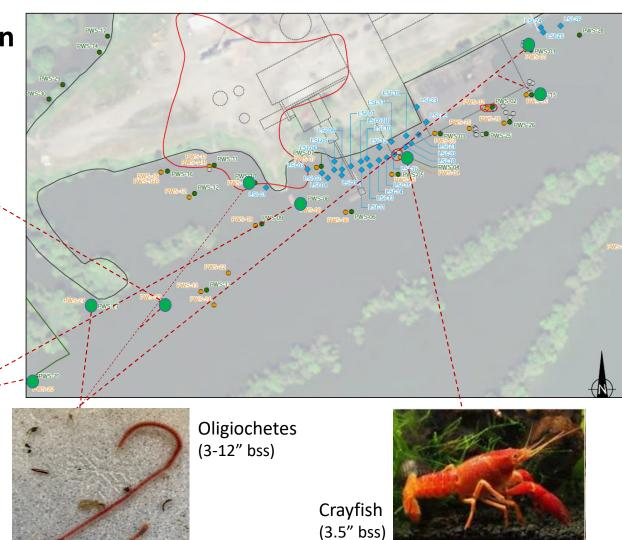
Macroinvertebrates Observed in the Upper Foot of Sediment



Corbicula (4" bss)



Lamprey Ammocetes (2-5" bss)



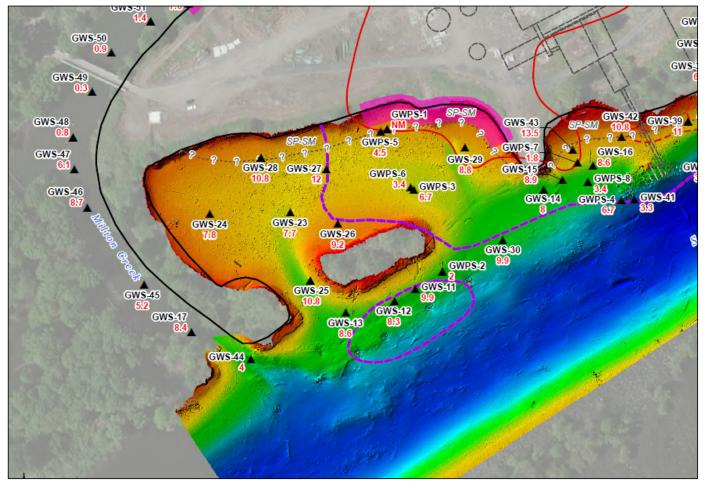
Mapping Bathymetry and GW Discharge Areas

Multibeam Bathymetric Survey +/- 5 cm

Thermocouple Temperature Sensor +/- 0.1° F

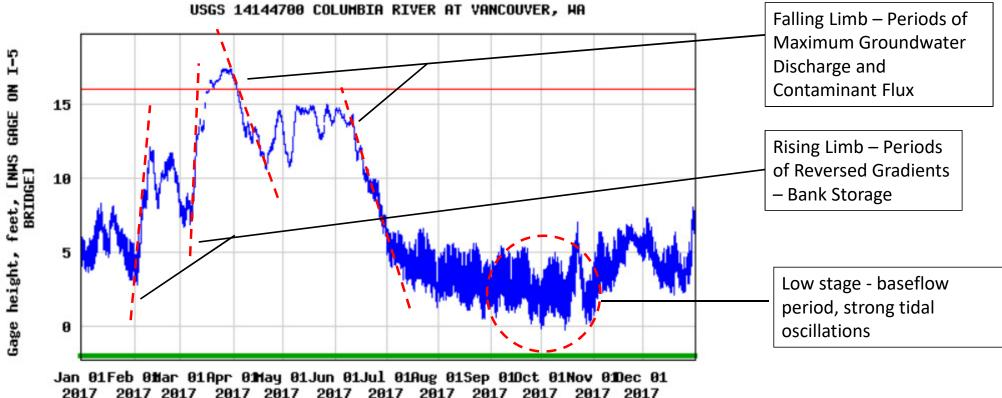


(8.4) = Surface water minus porewater at 8" bss – degrees fahrenheit



Temperature Survey July 2017

Selecting the Period for Sampling



Sampling Sediment and Porewater in the Lower Willamette River, EPA GW-SW Interaction Workshop, November 16, 2018; Henning Larsen R.G., Oregon DEQ

Seasonal Changes in River Stage

• approximately 15 feet in 2017

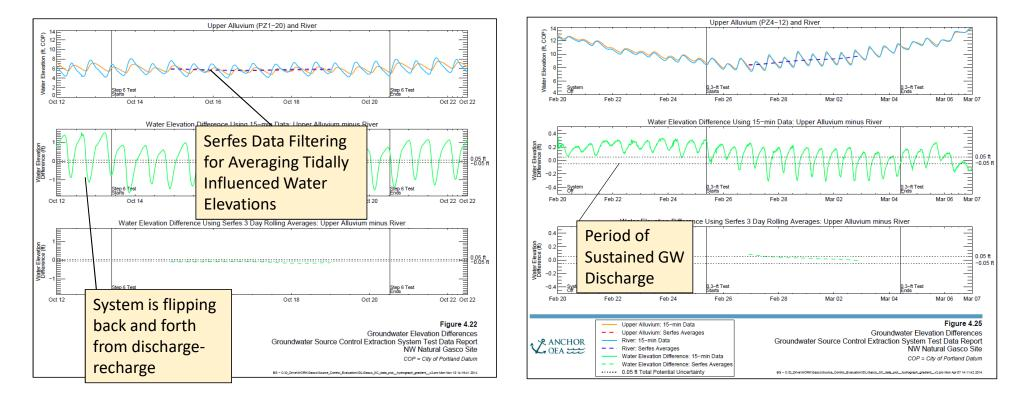




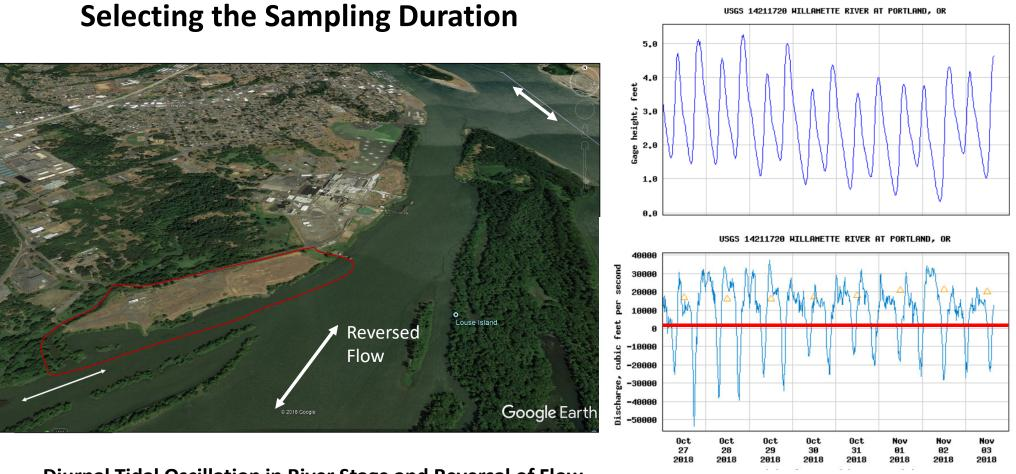


June 29, 2011

Continuous Elevation Monitoring of GW and SW - Seasonal Gradient Analysis



Hydrographs from GASCO Site located15 miles upstream



Diurnal Tidal Oscillation in River Stage and Reversal of Flow

Summary of Findings and Decisions

- Biologically Active Zone at a minimum extends to 30 cm below the sediment surface. Sampling depth chosen to evaluate impairment of aquatic habitat 22.5-27.5 cm bss
- No areas of focused GW discharge identified. Data interpretation is uncertain.
- Based on bathymetry, positioned several porewater sampling locations to evaluate horizontal transport of dissolved-phase contamination
- Based on GW-SW gradients, water temperature, and logistics July and October chosen for sediment porewater sampling
- Pore-water initially analyzed using the ASTM method D7363-13a <u>Method for Determination of Parent and</u> <u>Alkyl Polycyclic Aromatics in Sediment Pore Water Using Solid Phase Micro-Extraction (SPME)</u>
- Shifted to polyethylene (LDPE) strips for 3rd round of pore-water sampling to provide longer-term 28-day exposure period for evaluating chronic ecological risks during periods of high tidal fluctuation

Sampling Devices

Surface Water Sampling Cage Containing LDPE Media



Sediment Probe with PDB



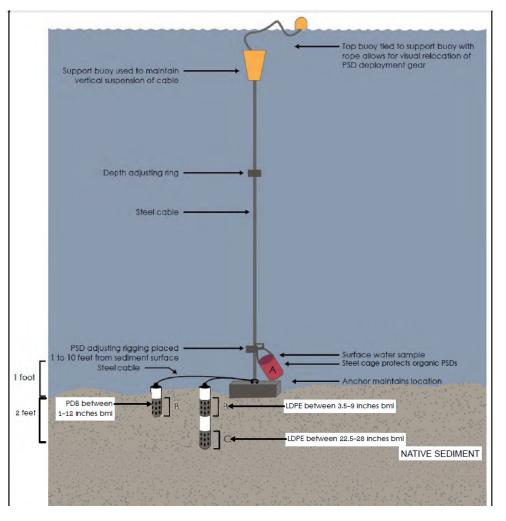
LDPE wrapped column within the sediment probe



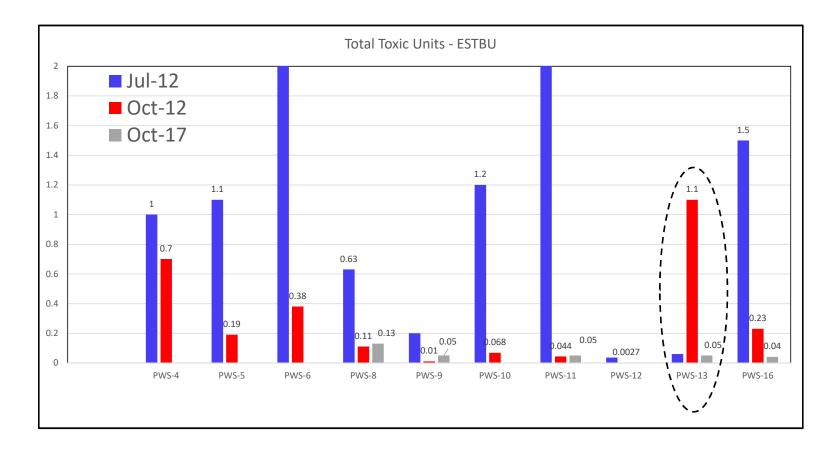
Deployment of LDPE and PDB Samplers



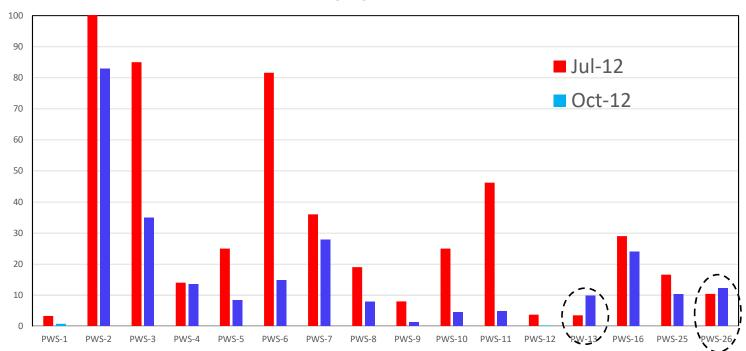
Sampling Sediment and Porewater in a Tidally Influenced River, EPA GW-SW Interaction Workshop, November 16, 2018; Henning Larsen R.G., Oregon DEQ



Seasonal Variability in Porewater Concentrations



Seasonal Variability in Shallow Sediment PAH Concentrations



Total PAHs (mg/kg) Shallow Sediment

Vertical Distribution of Freely Dissolved PAHs in Porewater (IWTUs)

