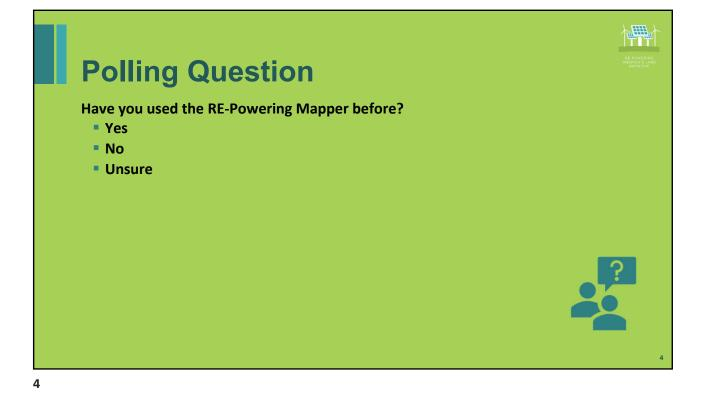

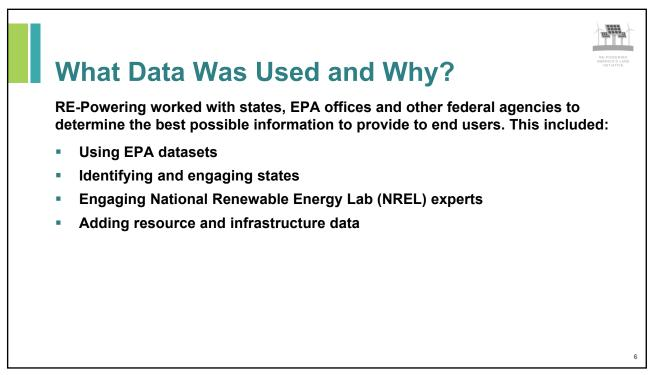



EFA 1. Data 2. Screening Criteria 3. Pulling it all Together 4. Mapper Upgrades 5. Mapper Demonstration Table of Contents



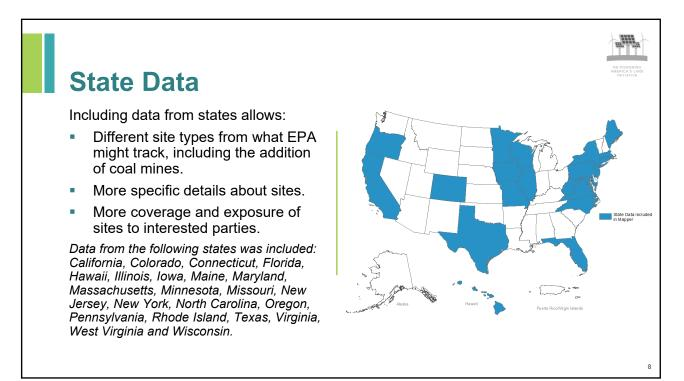


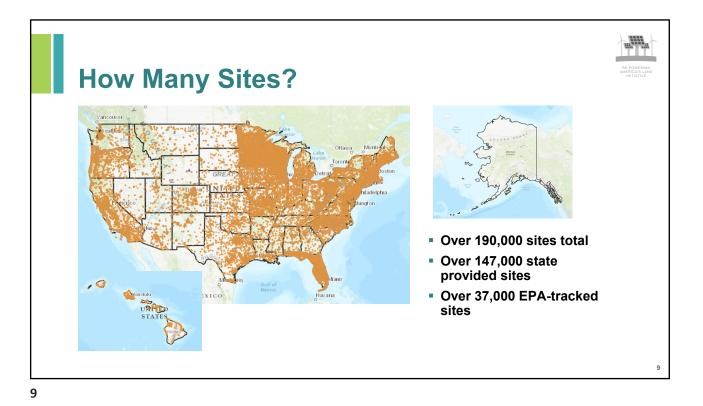


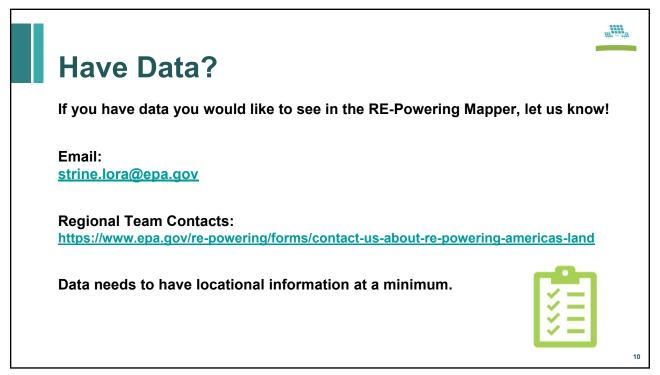


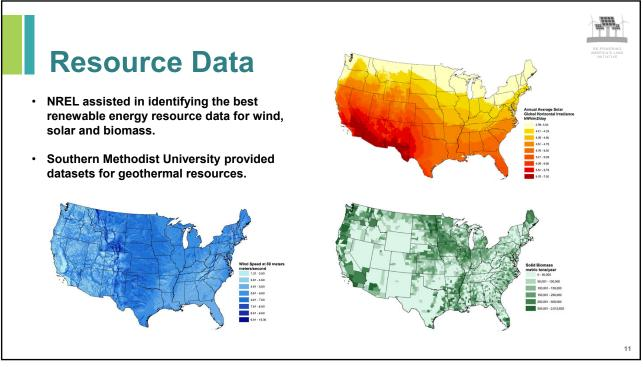




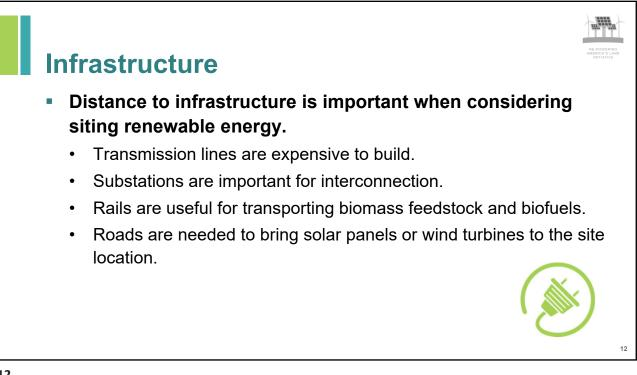








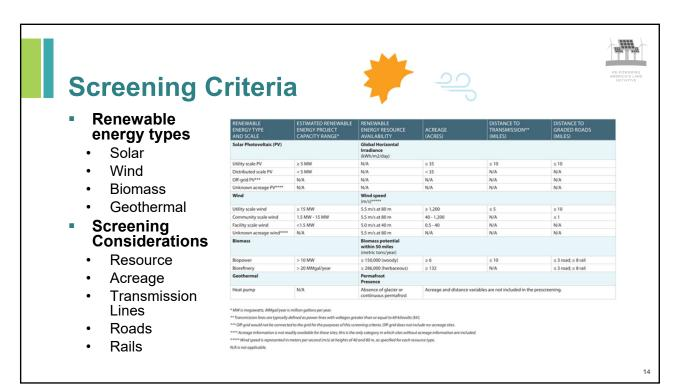




Screening Criteria

13

€PA

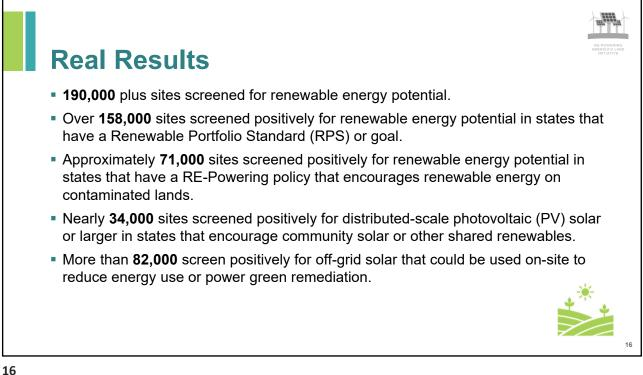


HIII

€PA



Pulling it all Together





17

Pulling it all Together – End Products

RE-Powering Mapper:

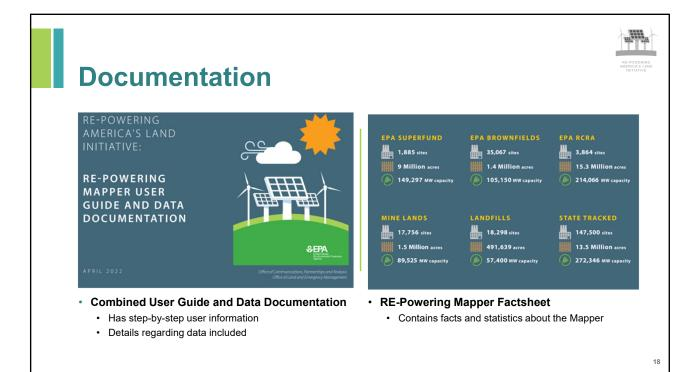
An interactive web application, allows users to identify contaminated lands, landfills and mine sites for renewable energy development.

RE-Powering Geodatabase:

ESRI geodatabase containing screened sites from the RE-Powering Mapper

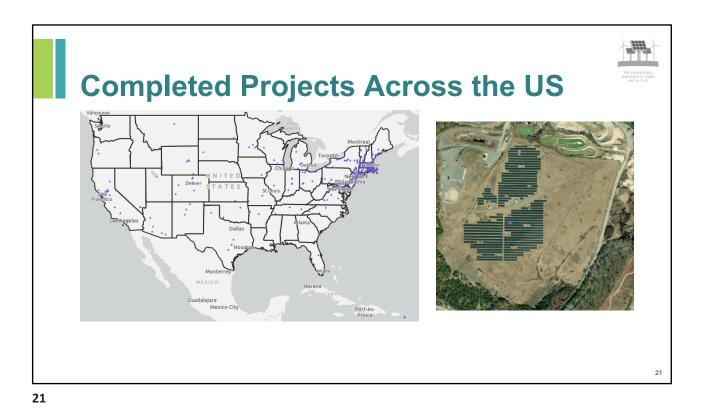
RE-Powering Spreadsheet:

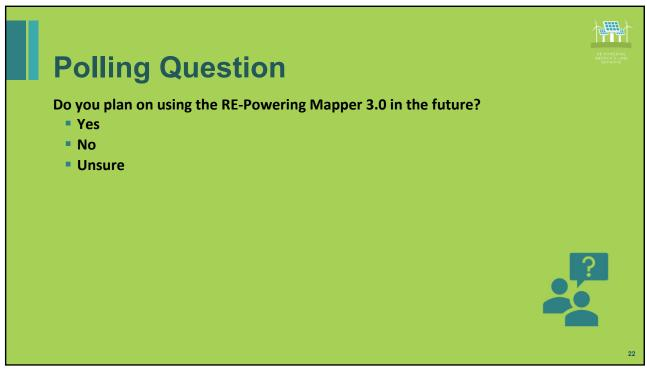
Microsoft Spreadsheet containing screened sites from the RE-Powering Mapper



Mapper Upgrades

<section-header><image><image><image><section-header><list-item><list-item><list-item><list-item><list-item><list-item><list-item>





Thank You!

RE-Powering would like to thank the following groups for providing data and insight into the RE-Powering Mapper:

- EPA
- ORISE Research Fellows
- National Renewable Energy Lab
- State Agencies
- Beta Testers
- GDIT
- North Point Geographic Solutions

Without you RE-Powering Mapper 3.0 would not be nearly as awesome as it is!

23



