



M2S2 Keynote Address

29 August 2013

Jim Daniel

Chief, Cleanup & Munitions Response Division US Army Environmental Command

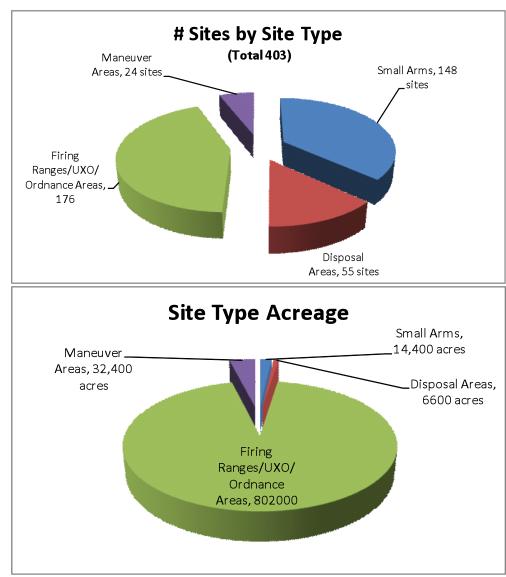
Our mission is to lead and execute environmental programs and provide expertise that enables Army training, operations, acquisition and sustainable military communities.

ENABLING MISSION READINESS



PROGRAM SCOPE / STATS

SITE DIFFICULTY



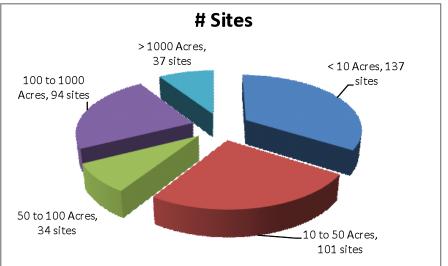
- 40% of sites are small arms or maneuver areas and relatively easy to address
- Disposal areas can be bounded
- Firing Ranges and UXO/Ordnance Areas make up majority of sites and acreage
 - Varied terrain (forest, water, mountainous)
 - Varied geology (interference)
 - Incomplete site histories



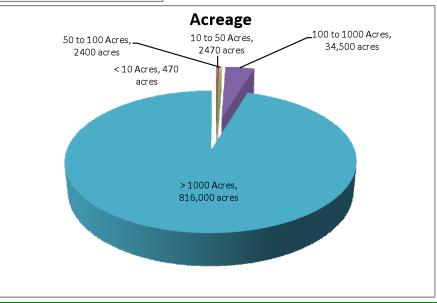
PROGRAM SCOPE / STATS

SITE SIZE





- 1/3 of sites are less than 10 acres manageable cleanup
- 2/3 of sites are less than 100 acres manageable characterization
- 1/3 of sites over 100 acres up to 476K acres
- 37 site comprise over 816K acres







•Technological limitations on characterization and cleanup

- Rugged terrain
- Water ranges
- Geologic interference
- Detection vs Discrimination
- Lack of remediation standard Safety driven
- Lack of clear land reuse to focus cleanup
- Fiscal constraints Future funding isn't looking good





Risk Management

- Characterize to define and bound the area of risk
- Land Use Controls until a final remedy is in place
- Surface clearance to address exposure inherent in land use (hunting, hiking, forestry, etc.)
- Focus full cleanup on areas not controlled by Army (off-post) and areas of planned development
- Land Use Controls until defined land use (grading plans, building footprint, etc.)
- Leave the "Back 40" alone until needed

THIS ISN'T A WALK AWAY APPROACH – IT IS RISK MANAGEMENT





QUESTIONS???