

Why would one delineate mine materials?

Mine Remediation Projects

- Understand potential connections between suspect source materials and observed water quality effects
- Delineate problematic materials
- Support remedial action decisions

Active Mine Projects

CDM Smith

- Manage potential environmental liabilities
 - Comply with environmental regulations



Cause?



Effects?

What are mine materials?



Tailings



Spent ore



Highwalls

CDM Smith



Waste rock

Mine Materials are potential source materials for dissolved metals in surface water and groundwater

Effective Mine Material Delineation

Mine Remediation Projects

Supports

CDM Smith

- Accurate alternative assessment
- Reasonable cost estimates
- Sound remedial action decisions
- Effective remedial designs
- Successful remediation
- Data often support multimillion dollar decisions

Active Mining Projects

- Supports
 - Mine permitting activities
 - Environmental management
 - Successful reclamation
- Manages potential environmental liabilities
 - Clean Water Act, CERCLA
 - Various state environmental laws

Approach to Data Collection and Analysis

- Rapid field geochemical characterization
 - Triad approach
 - Save costs throughout project lifecycle
 - Utilize field tools for real time measurement
 - Conduct laboratory verification
 - Components

CDM Smith

- Lithological examination, field paste pH, FPXRF
- Real time geospatial database
- Coupled laboratory analysis
 - Acid base accounting
 - Extraction tests
 - Total metals analysis
- Weight of evidence statistical approach



Approach can be applied at various project phases and in various levels of detail

Reconnaissance Phase

- Quick field survey
- Limited or no laboratory verification
- Qualitative data analysis
- Site Characterization Phase
 - More detailed surveys
 - Laboratory verification
 - Statistical data analyses
- Reclamation or remediation phase
 - Confirmatory sampling
 - Detailed surveys
 - Lab verification
 - Statistical data analysis



Formosa Mine- West Encapsulation Mound Waste Rock Dump

Formosa is a good example of a comprehensive site characterization phase program

CDM Smith

Interdisciplinary Field Team

Geologist

- Identifies mineralized rock based on lithology, alteration, and mineralization
- Guides dynamic work strategies based on geology and other visual indicators of mine materials
- Environmental scientist
 - Collects field paste pH and FPXRF measurements
 - Collects samples for laboratory analysis
- Field technician
 - Collects GPS data using a resource grade instrument (<1m accuracy)



CDM Smith

Coupled Laboratory Analyses

- Acid base accounting
 - Modified Sobek (1978) method
 - Estimates propensity of sample to generate ARD in the future
- Extraction Tests
 - Modified Synthetic Precipitation Leach Procedure
 - Estimates propensity of sample to leach metals and metalloids when exposed to percolating water
- Total Metals Analyses
 - Provides information regarding "total" content of selected metals and metalloids
- SEM-EDS mineralogical analysis
 - Provides information on mineralogy of samples to support ABA data interpretation

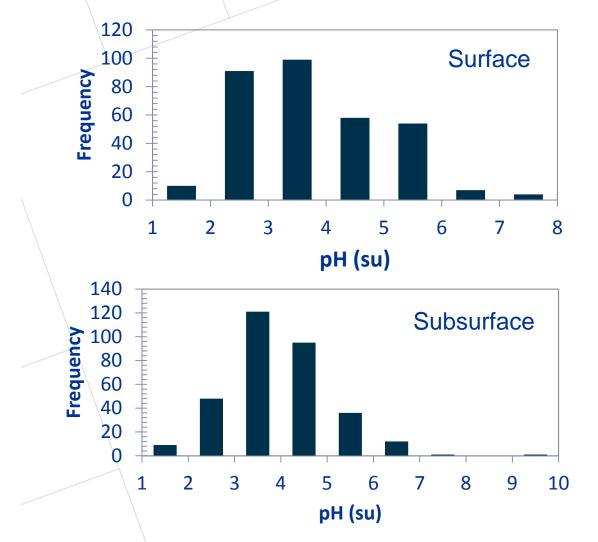
CDM Smith **Putting it All Together**

Goals

CDM Smith

- Identify mine materials that are causing water quality problems
- Delineate the areal extent, depth and volume of these materials
- Weight of Evidence Approach
 - No one laboratory analysis can answer the study questions
 - Sound answers are developed with weight of evidence approach
 - Components
 - ARD potential
 - ML potential
 - Metals concentrations

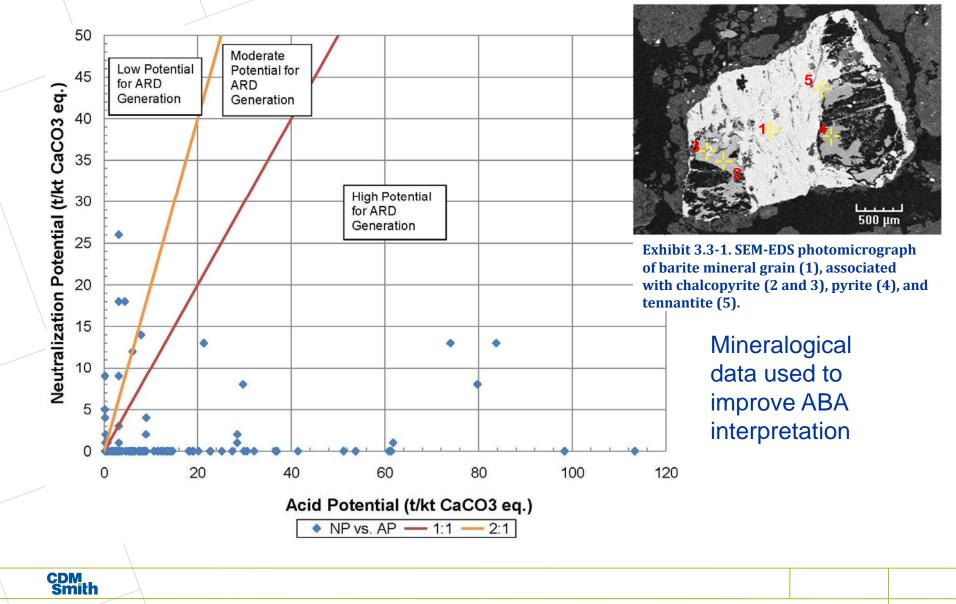
Field Paste pH Data



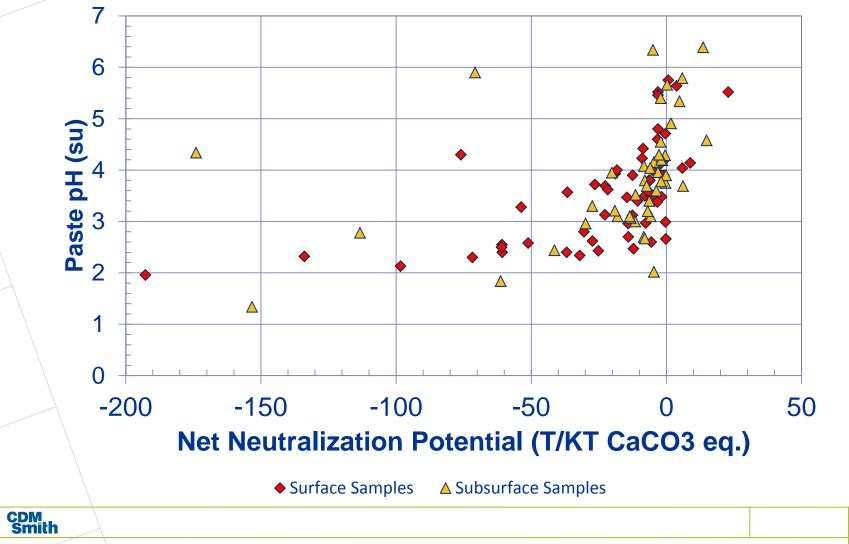
- pH measured in a paste of fine grained sample and DI water
- Measures products of previous sulfide oxidation and acid generation
- Only appropriate for weathered mine materials
- Data show Formosa mine materials to be moderately to strongly ARD generating

CDM Smith

Laboratory Acid Base Accounting Data



Comparison of Field Paste Ph with ABA



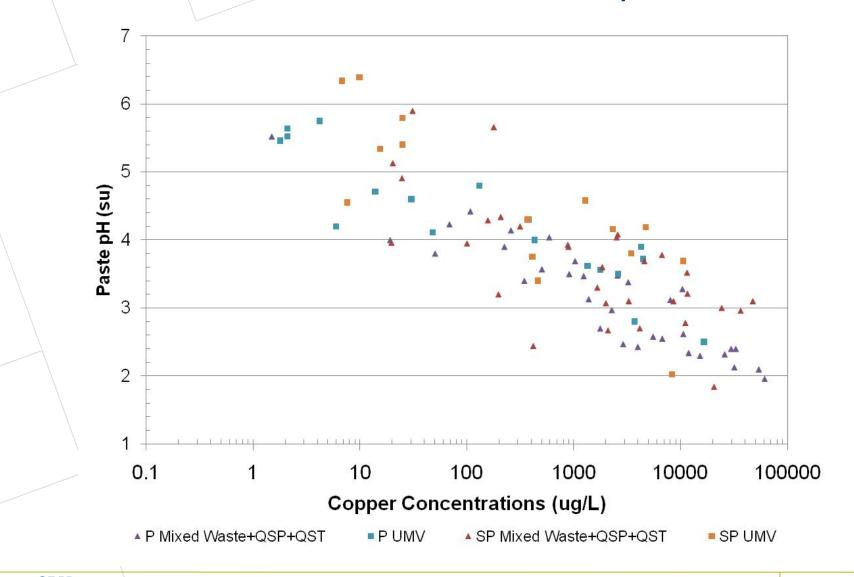
Extraction Tests

- Evaluates metals and metalloids that are rinsed from the sample when it is exposed to water
- Bottle roll or column rinse tests
- Generally use deionized water or simulated precipitation as an extraction fluid
- Examples

CDM Smith

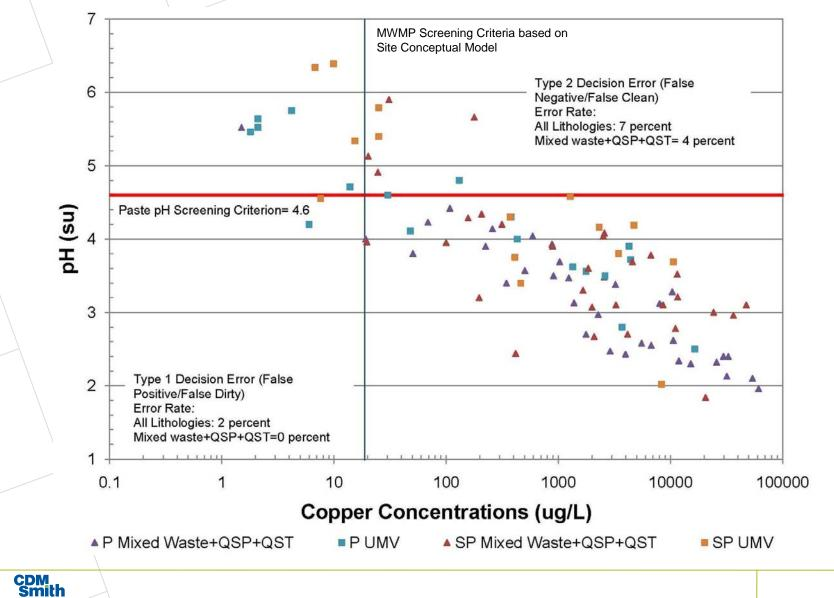
- Synthetic Precipitation Leach Procedure (EPA Method 1312)
- Meteoric Water Mobility Procedure (ASTM Method E2242-07)
- USGS Field Leach Test
- Modified SPLP extraction tests used at Formosa
 - + Reduced water to rock ratio as compared with standard SPLP

Modified SPLP vs. Paste pH- Cu

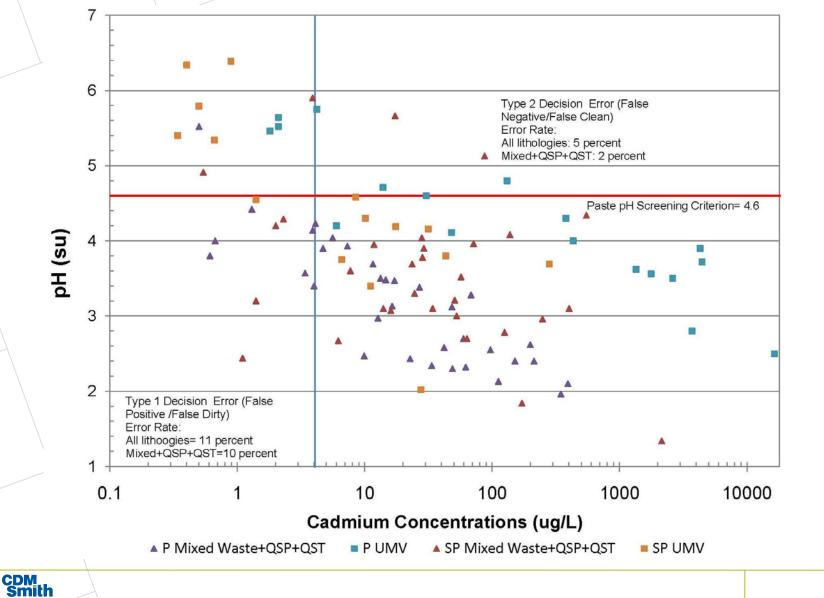


CDM Smith

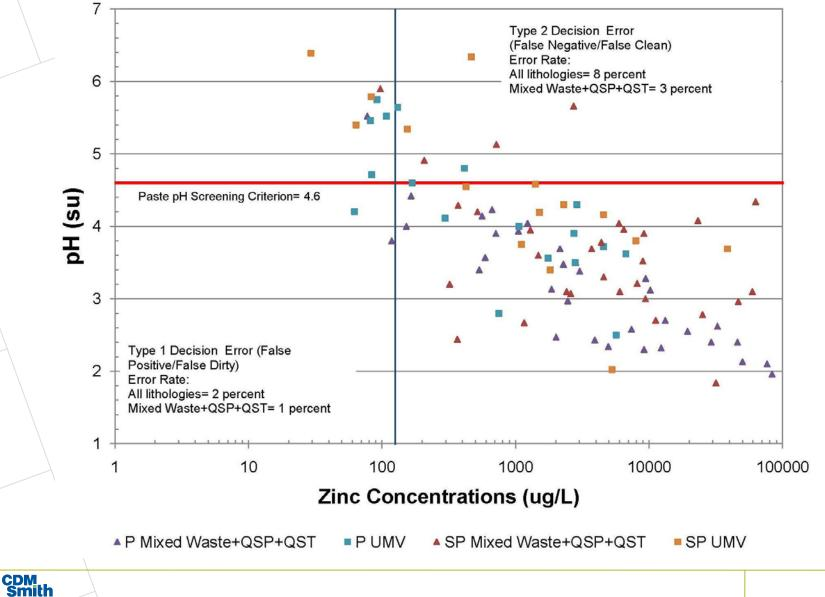
Development of Field Paste pH Criterion- Cu



Development of Field Paste pH Criterion- Cd



Development of Field Paste pH Criterion- Zn



Analysis of Field Paste pH Criterion

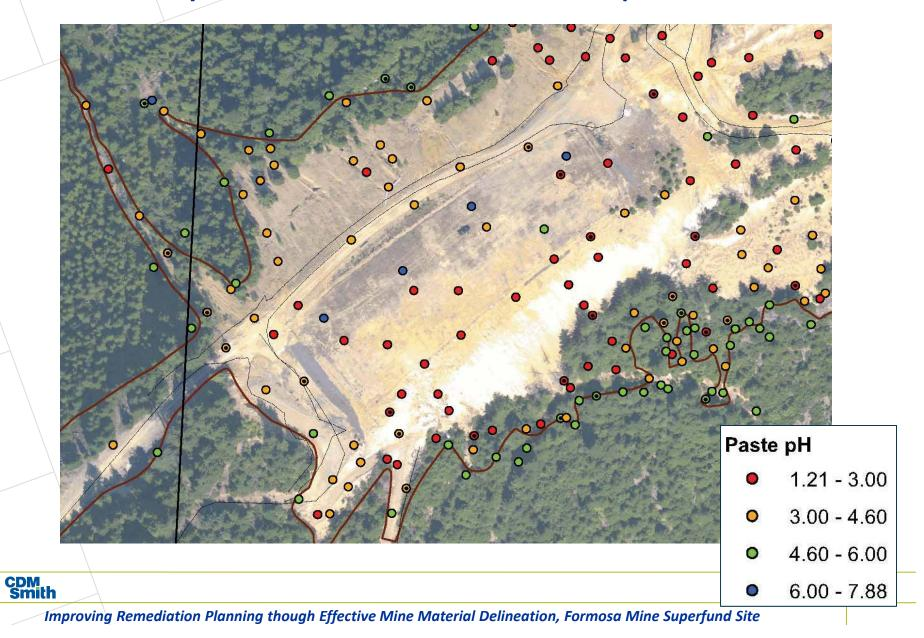
Decision Error Rates Field Paste pH Criterion: 4.6 su

	Paste pH		Paste pH+ Lithology	
Analyte	False Negative (%)	False Positive (%)	False Negative (%)	False Positive (%)
Cadmium	5	11	2	10
Copper	7	2	4	0
Zinc	8	2	3	1

Weight of Evidence Approach Improves Decision Error Rate

CDM Smith

GIS Analysis based on Field Paste pH Criterion



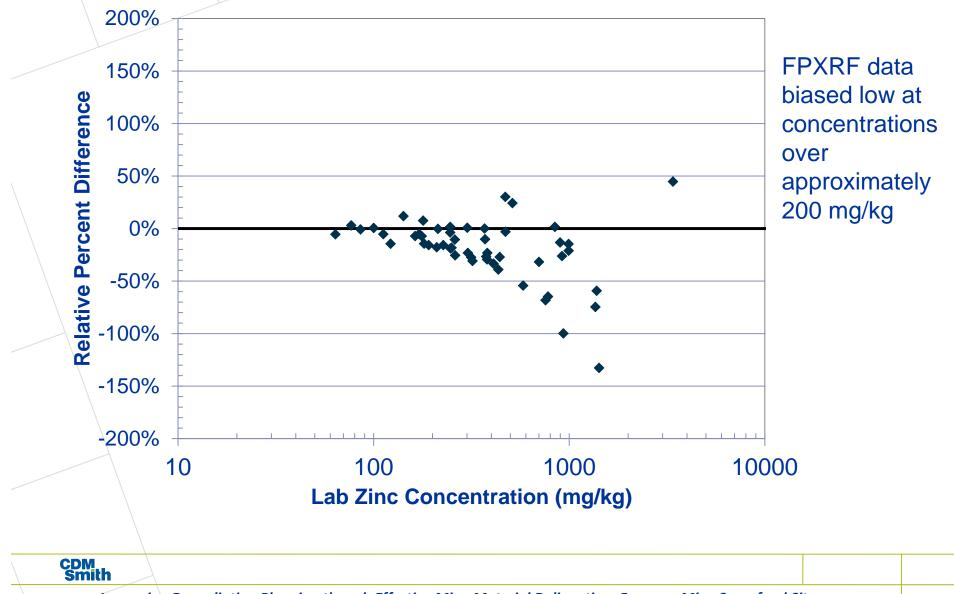
Use of Field Portable XRF

- Useful to measure total metals concentrations
- Total metals concentrations do not necessarily correlate to potential water quality effects
- Used at Formosa to evaluate boundary between mine materials and natural soils
 - Samples prepared in the field using disposable -1.5 mm sieves
- XRF data validated with laboratory check samples

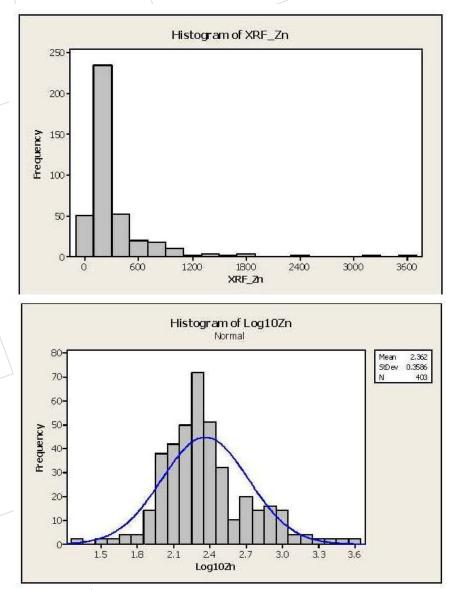
CDM Smith



FPXRF Accuracy- Zn



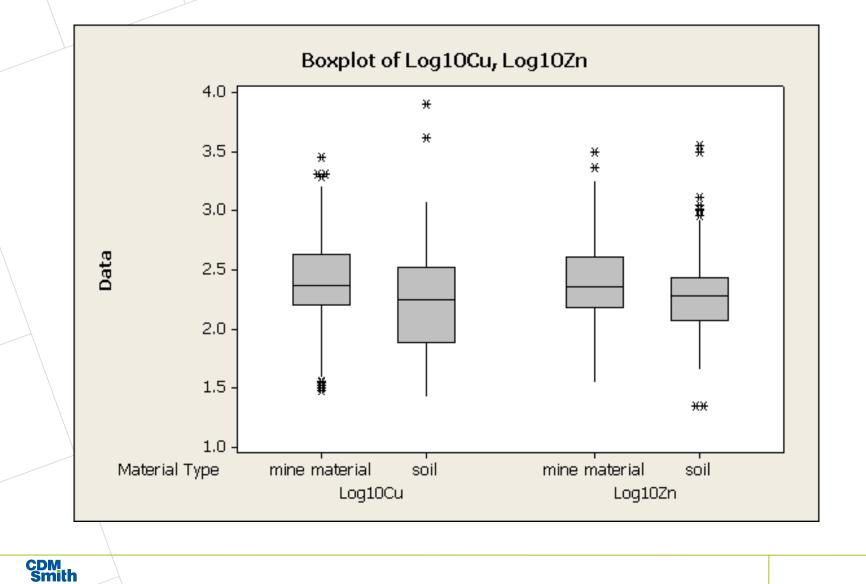
Formosa FPXRF Data- Zn



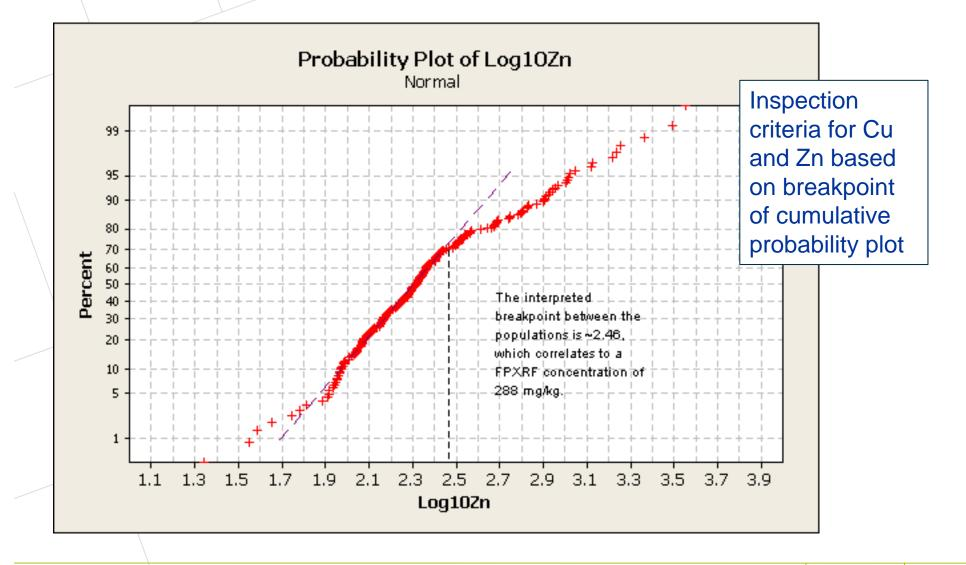
CDM Smith

- Data are positively skewed
- Log transformation suggests bimodal distribution
- Hypothesized to be related to sampling of the geological boundary between mine materials and natural soils

Formosa FPXRF Data



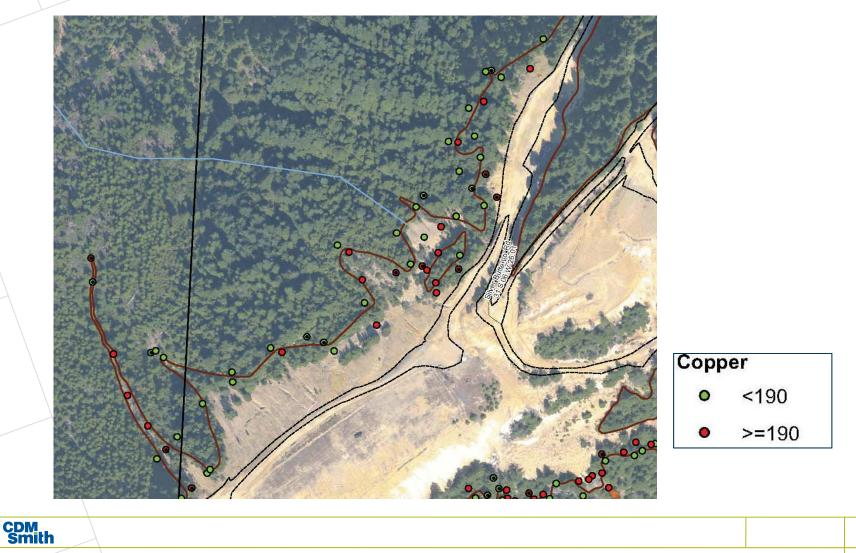
FPXRF Inspection Criteria



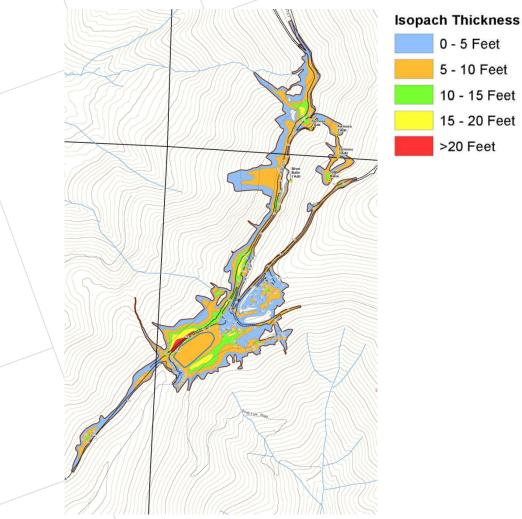
Improving Remediation Planning though Effective Mine Material Delineation, Formosa Mine Superfund Site

CDM Smith

Application of FPXRF Inspection Criteria



Adding the Third Dimension



CDM Smith

- Depth shown as thickness isopachs
 - 3-dimensional model generated in ArcGIS
 Spatial Analyst to support volume estimation
 - Depth and volume characterized in sufficient detail to support feasibility study analyses

What Did We Learn?

Study Questions

- ARD potential?
- Metals leaching potential?
- Horizontal and vertical extent?
- Volume?

CDM Smith Study Conclusions

- ARD generating mine materials identified
- Mine materials that leach metals delineated
 - Evaluated with respect to CSM
 - Known and acceptable decision error rates
- Areal extent, depth and volume defined

Conclusions

Rapid field geochemical characterization performs well at answering study questions

Method applicable at various project phases and in various levels of detail

Provides for efficient and detailed characterization, while managing investigation costs

- Thanks to our partners!
 - US EPA
 - US Bureau of Land Management
 - Oregon DEQ
 - USGS

CDM Smith

